

City Deal | City Centre Enabling Infrastructure Public Realm

Derek Dunsire

PRINCIPAL OFFICER: DRS CITY CENTRE REGENERATION / CITY DEAL

Strategic Context



National Planning Framework 3



Proposed Strategic Development Plan 2016



Glasgow Economic Leadership



Glasgow City
Development Plan 2016



Glasgow City Vision 2012



City Centre Strategy 2014-19

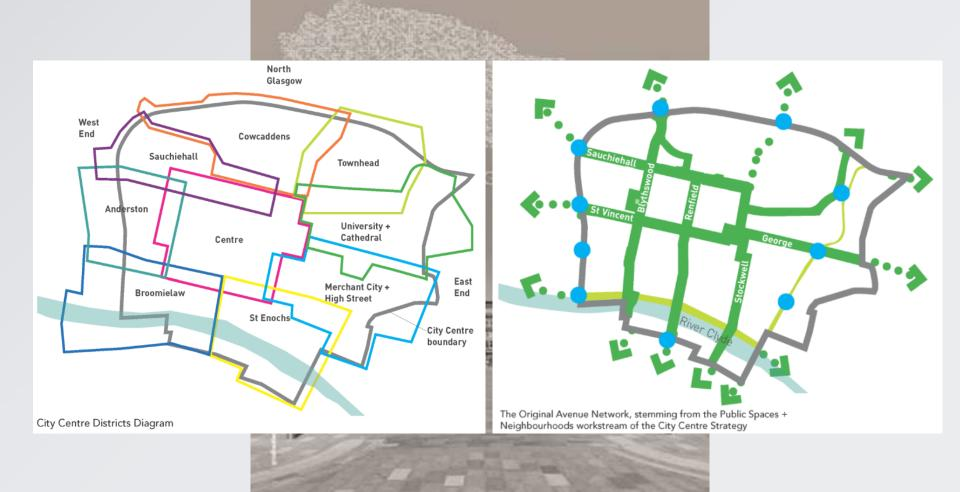


FDI Strategy



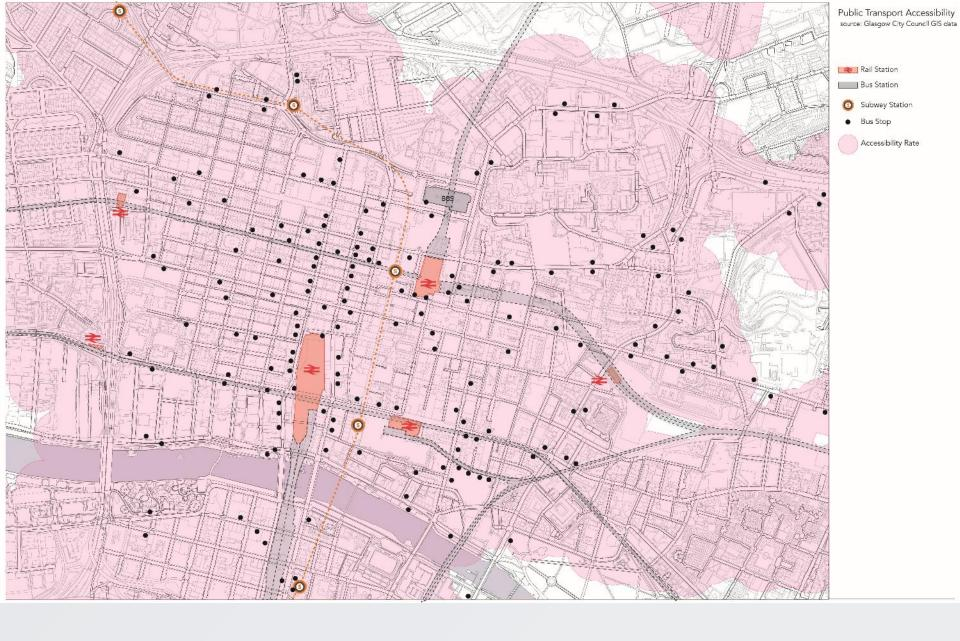
City Centre
Transport Strategy 2014-24

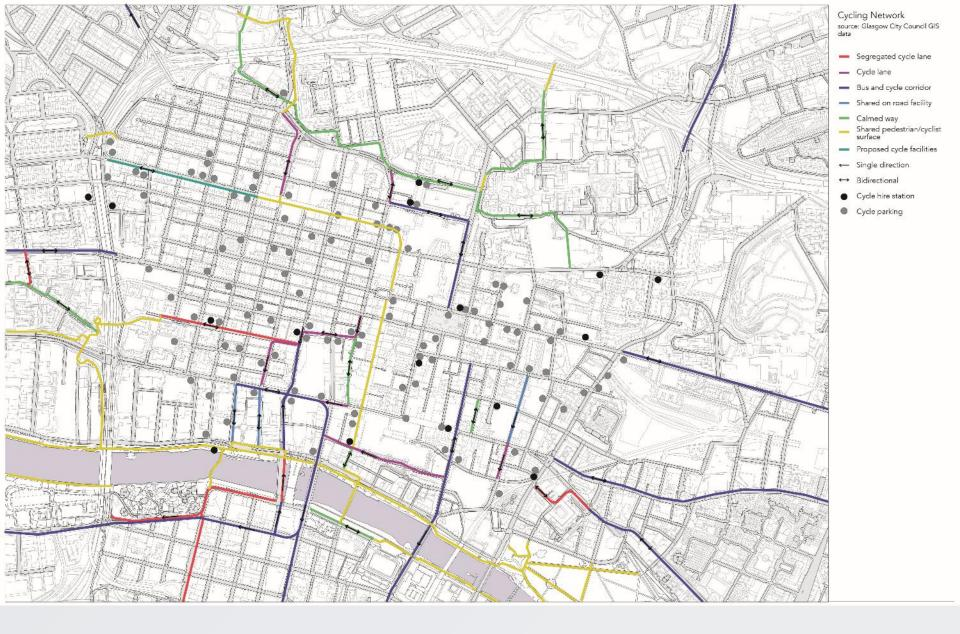
CCS Districts Strategy



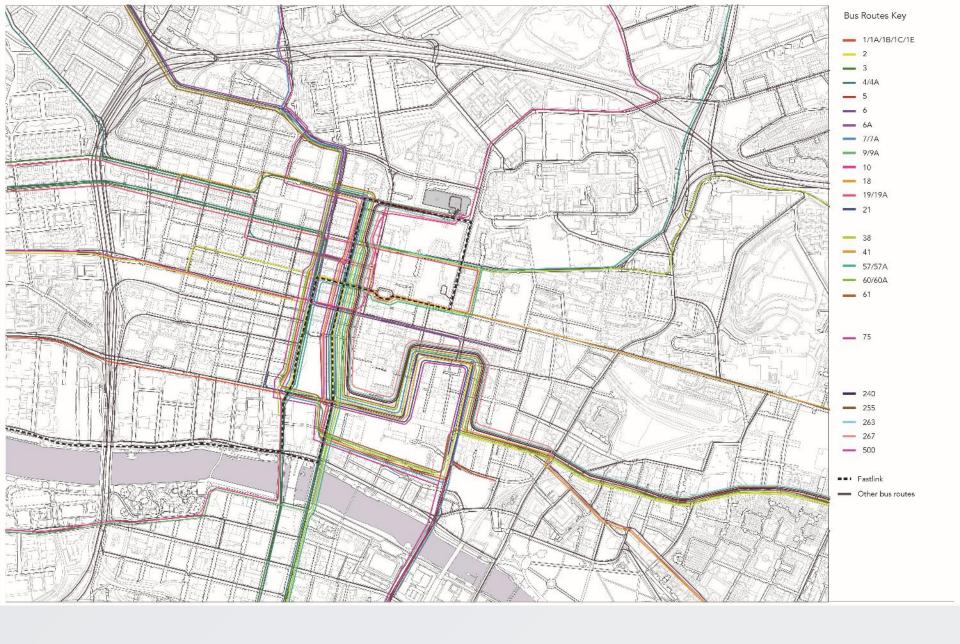
Project aims and objectives

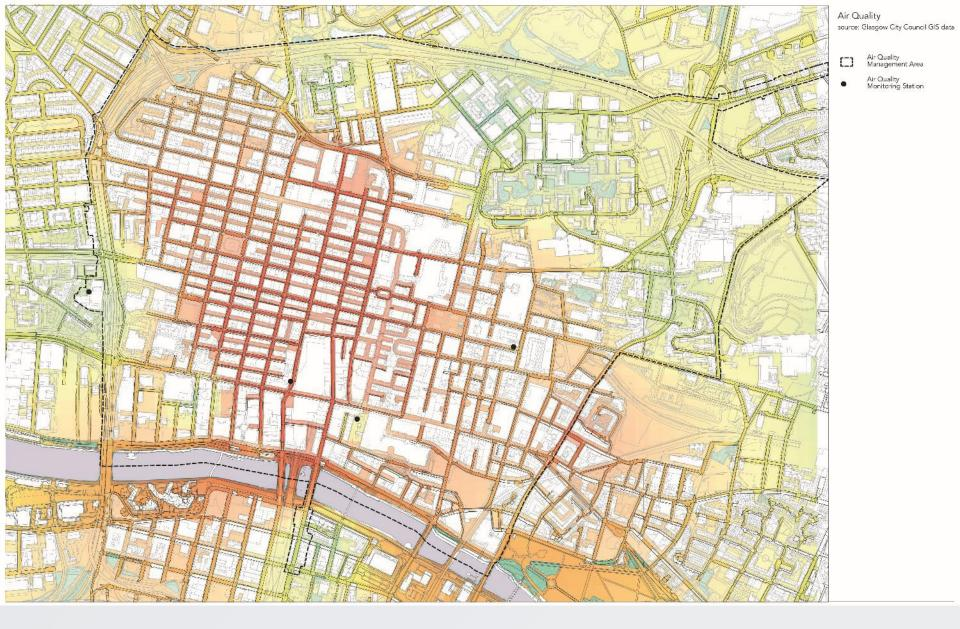
- Principal Avenues throughout the city centre will introduce an integrated network of continuous pedestrian and cycle priority routes to connect key areas and transport nodes and link the city centre with the surrounding neighbourhoods
- Avenues will be used as the binding mechanism to integrate regeneration and place-making initiatives
- They will be a visible and tangible demonstration of the City's intent to transform the quality of the environment and its readiness for climate change
- They will incorporate gateways around the city centre to make it easier and more attractive for pedestrians and cyclists to cross physical barriers, like the M8
- <u>Objectives</u>: improved connectivity, pedestrian-friendly street design, greening, smart infrastructure, surface water management solutions, underground/pop-up services





Mapping the City Centre - Cycling

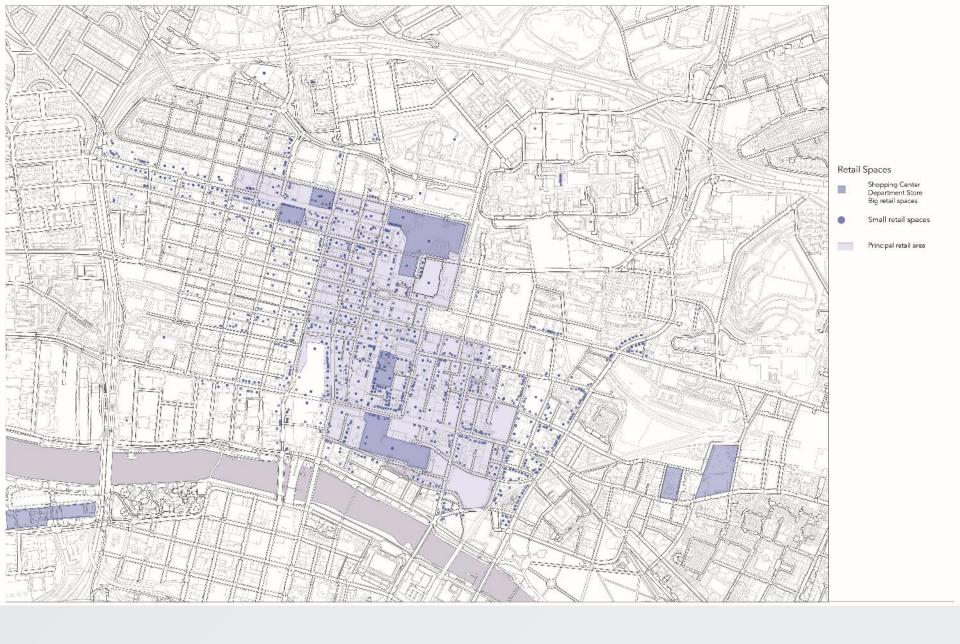




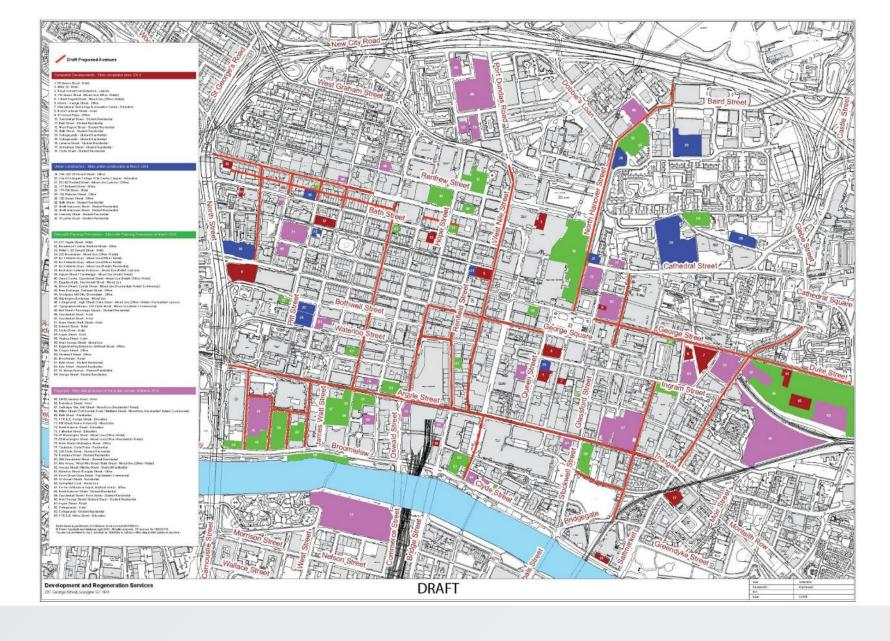
Mapping the City Centre – Air Quality



Mapping the City Centre – Flood Risk



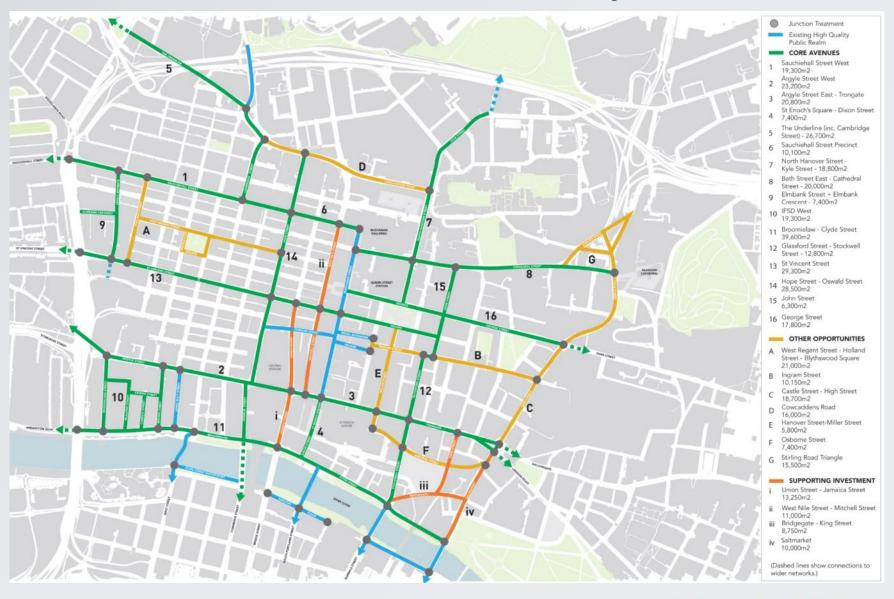
Mapping the City Centre – Retail Activity



Project scope: Avenues

- Delivery of 16 street public realm interventions (estimated 10 contracts) plus the ERDF ISL project
- 3-stage Options Appraisal:
 - Strategic: type of intervention
 - Outline: selected streets and spaces; design principles
 - Final: detailed and technical Avenue design
- £115m estimated cost; £240m GVA uplift over 20 years

EIIPR route map



Design Elements & Deliverables

Direct Benefits	Quantum
Public Realm (New & Enhanced)	184,380sqm
Blue/Green Infrastructure – Rain Gardens	6,930sqm
Road Network (Enhanced)	12,810m
Walk way (New & Enhanced)	14,435m
Cycle Track (New & Enhanced)	9,315m
Junction Upgrades	50
Green Infrastructure – Street Trees	250
Construction jobs	1,698

Project scope: Block A

- Sauchiehall Street Avenue (Charing Cross to Rose Street)
- Phase 1 delivery:
 - Argyle Street (Junction 16 to Trongate), St Enoch Square, Dixon Street
 - Underline and Sauchiehall Street precinct (Rose Street to Buchanan Street)
 - North Hanover Street / Kyle Street
 - > Bath Street East / Cathedral Street

Programme

- OBC City Centre EIIPR Dec 2016
- FBC ICT/ Lighting December 2017
- FBC SSA June 2017
- Sauchiehall Street Avenue Phase1 Construction start July 2017 / completion November 2018
- Procurement for SSA Phase2, Underline, North Hanover Street and Argyle Street
- FBC SSA Precinct October 2017
- FBC Underline February 2018
- FBC North Hanover Street June 2018
- FBC Argyle St West June 2018

Key Risks

- Utility Diversions
- Delivery of shared vision
- Procurement Constraints Construction, Materials
- Programming conflicts with other development
- Delays with proposed Traffic Regulation Orders
- Cost Increases
- Programme Slippage



Extent of Works

Sauchiehall Street (Charing Cross to Rose Street)
Elmbank Street, Holland Street, Pitt Street and Douglas Street

Project summary

- Sauchiehall Street Avenue (Charing Cross to Rose Street):
 - Two lane carriageway with raised tables / singlesurface road junctions
 - Segregated two way cycle lane and de-cluttered footways
 - Improved street furniture, bus shelters and street lighting
 - > Avenue of trees 27 trees, 5 species
- Elmbank Street, Holland Street, Pitt Street and Douglas Street

Sauchiehall Street looking west - before



Sauchiehall Street looking west - after




Sauchiehall Street looking east - before



Sauchiehall Street looking east - after



EIIPR route map



North Hanover Street looking north



Argyle Street looking east at Buchanan Street



Questions?

derek.dunsire@glasgow.gov.uk
0141 287 0148